

Fig. 1. Network of 5 km x 5 km squares - basic mapping units






Fig. 2 . Sattelite image of 5 km x 5 km square

3434_32The Aiviekste River valley near Laudona




Fig. 3. Sattelite image of 5 km x 5 km square with mapped grassland polygons

Fig. 4. Field form of mapped grasslands

BRIZA MED /

MENYA TRI MOUNT FON MYOSO ARV MYOSO CAE MYOSO MIC

3434_32
The Aiviekste River valley near Laudona

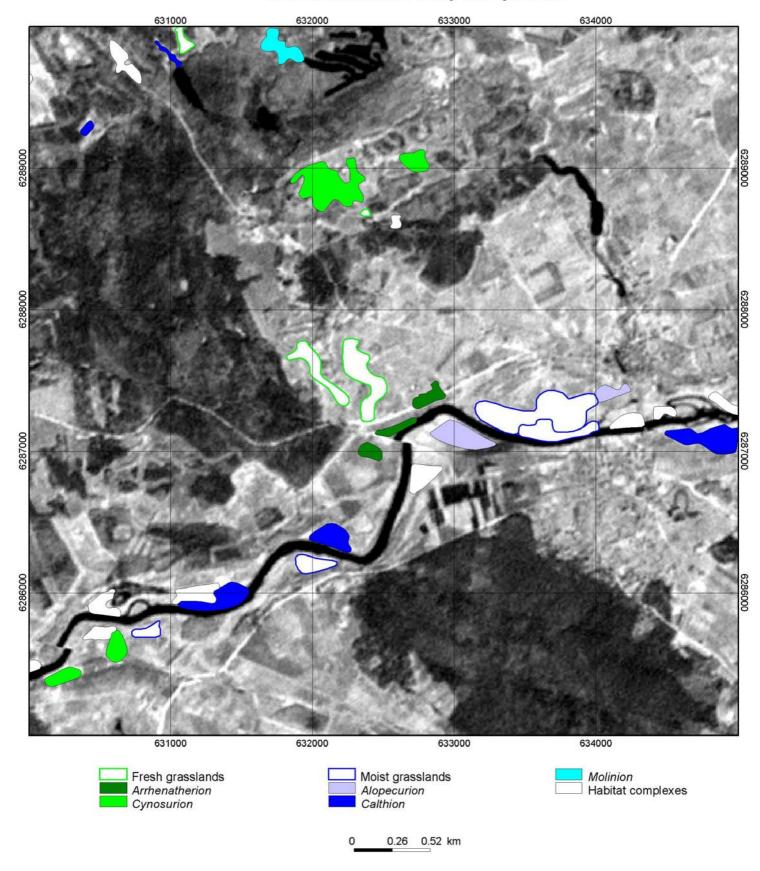


Fig. 5. Sattelite image of 5 km x 5 km square with mapped and interpreted grassland polygons